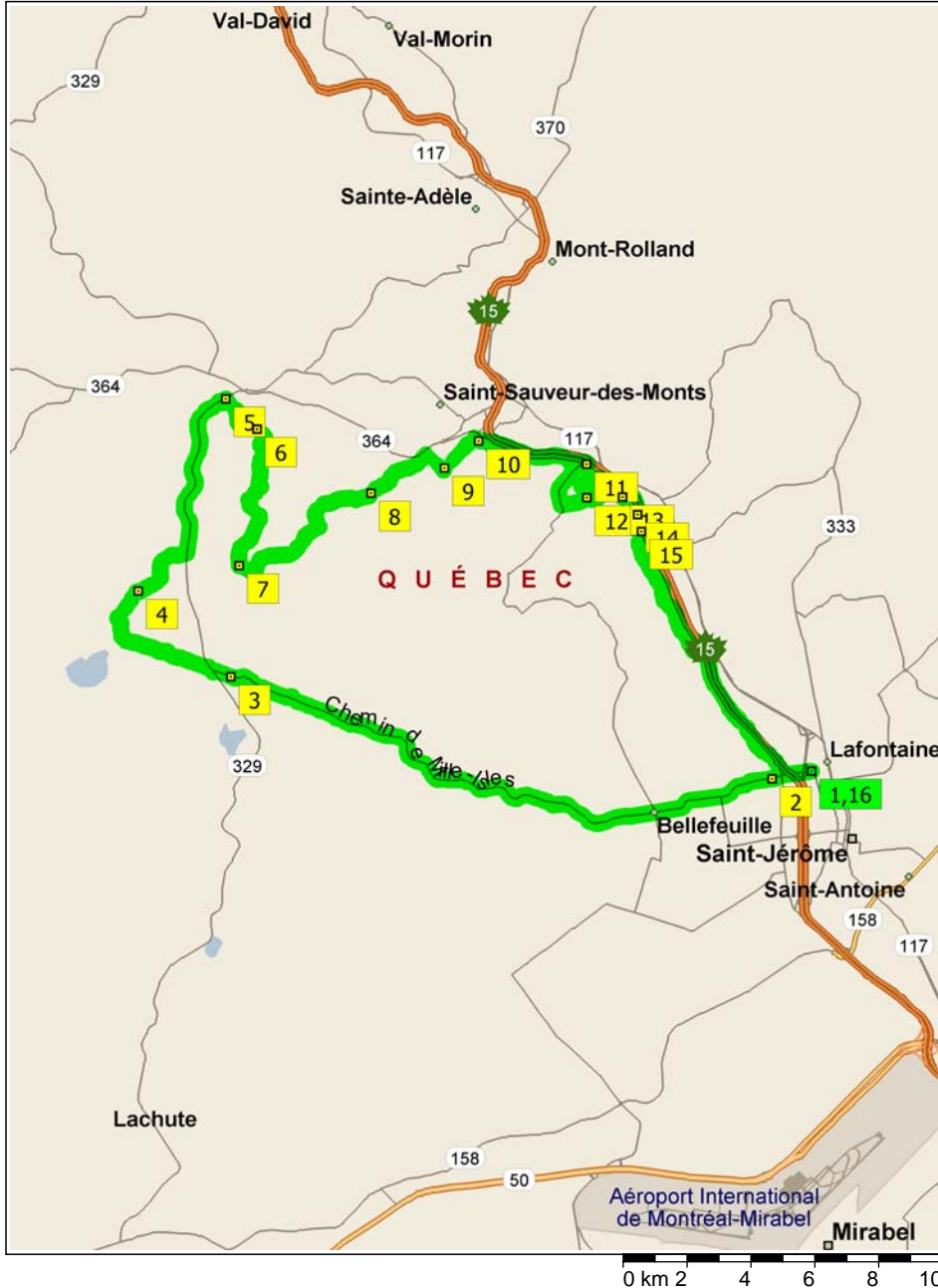
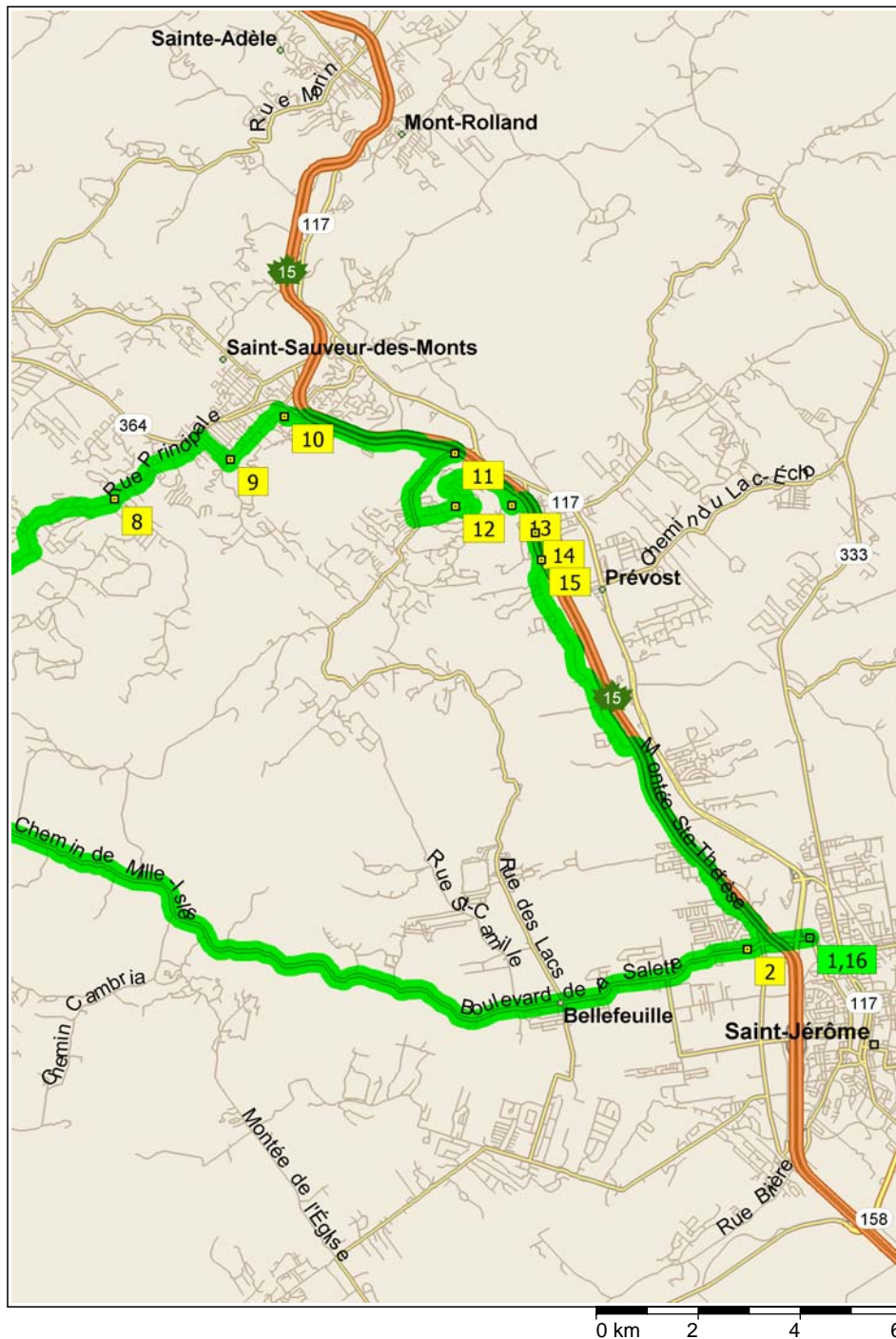


St-Jerome-Bellefeuille_72 km

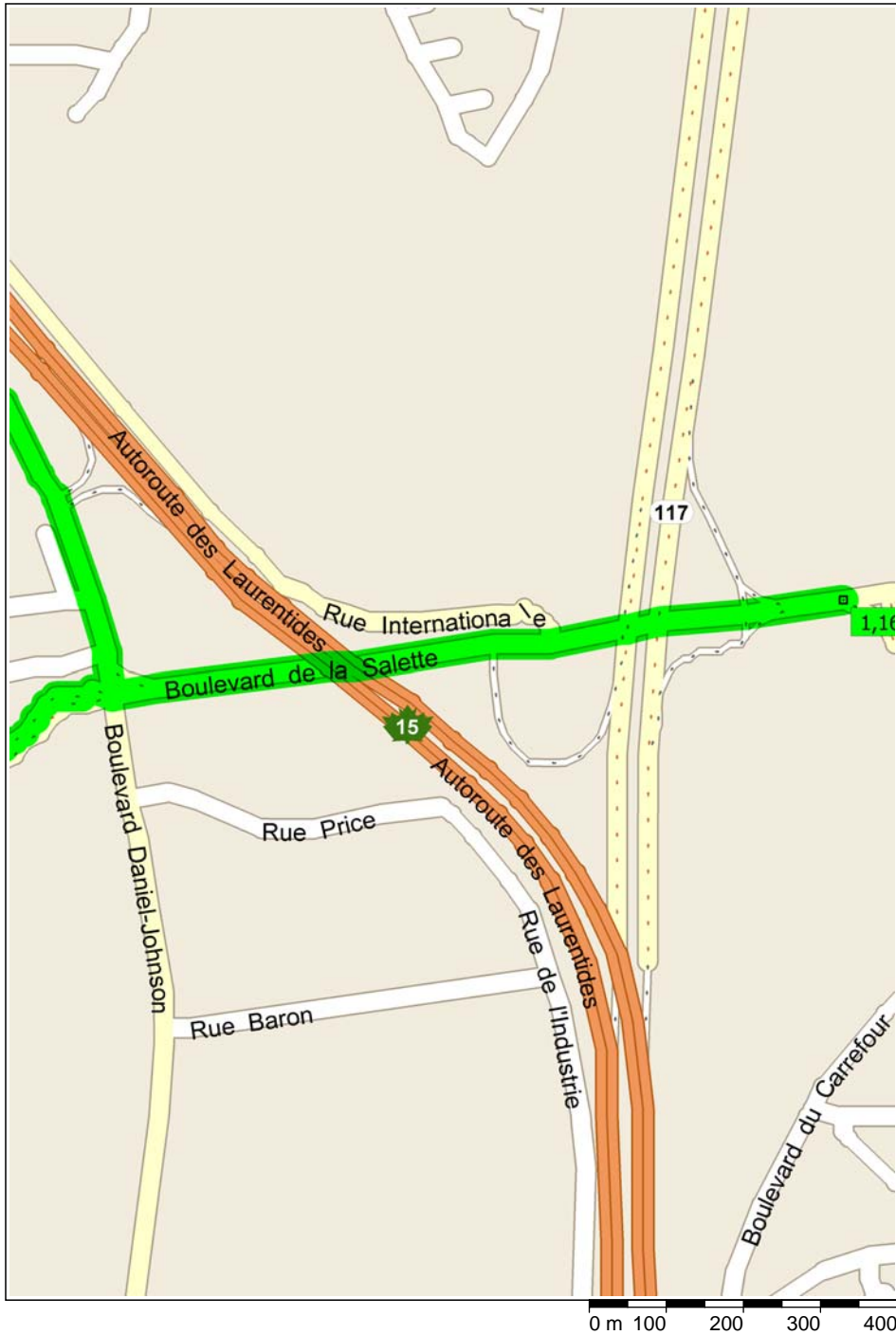
71.3 kilometers; 3 hours, 47 minutes



09:00	0.0 km	1	Depart near Lafontaine on Boulevard de la Salette (West) for 1.3 km
09:05	1.3 km	2	At near Lafontaine, stay on Boulevard de la Salette (North) for 6.1 km
09:27	7.4 km		Road name changes to Chemin de Mille-Isles for 13.0 km
10:08	20.4 km	3	At near Saint-Sauveur-des-Monts, stay on Chemin de Mille-Isles (West) for 0.6 km
10:10	21.0 km		Turn RIGHT (North-West) onto RTE-329 for 0.2 km
10:11	21.2 km		Turn LEFT (West) onto Chemin de Mille-Isles for 3.5 km
10:17	24.7 km		Road name changes to Chemin Kirkpatrick for 1.2 km
10:19	25.9 km	4	At near Saint-Sauveur-des-Monts, stay on Chemin Kirkpatrick (East) for 2.2 km
10:23	28.2 km		Turn LEFT (North) onto RTE-329 [Chemin du Village] for 5.6 km
10:41	33.7 km	5	At HWY-329, Morin-Heights QC, turn RIGHT (South-East) onto Chemin du Lac-Écho for 1.6 km
10:44	35.3 km	6	At near Saint-Sauveur-des-Monts, stay on Chemin du Lac-Écho (South-East) for 2.0 km
10:47	37.4 km		Bear RIGHT (South) onto Chemin Wood for 0.6 km
10:49	37.9 km		Turn LEFT (South) onto Montée Hamilton for 0.7 km
10:50	38.6 km		Road name changes to Côte du St-Gabriel O for 1.2 km
10:52	39.8 km		Road name changes to Côte St-Gabriel W for 0.5 km
10:54	40.3 km		Road name changes to Côte du St-Gabriel O for 50 m
10:54	40.3 km	7	At Chemin Kilpatrick, Saint-Sauveur QC, turn LEFT (East) onto Chemin Kilpatrick for 3.2 km
10:59	43.6 km		Turn LEFT (North-West) onto Chemin du Grand-Ruisseau for 1.6 km
11:03	45.2 km		Road name changes to Rue Principale for 30 m
11:04	45.2 km		Road name changes to Chemin du Grand-Ruisseau for 0.3 km
11:05	45.5 km		Road name changes to Rue Principale for 0.5 km



11:07	46.0 km	8 At near Saint-Sauveur-des-Monts, stay on Rue Principale (North-East) for 2.2 km
11:13	48.2 km	Turn RIGHT (South-East) onto Avenue de la Vallée for 0.8 km
11:15	49.0 km	Turn LEFT (North-East) onto Chemin du Lac-Millette for 50 m
11:16	49.0 km	9 At 506 Chemin Du Lac Millette, Saint-Sauveur-des-Monts QC, stay on Chemin du Lac-Millette (North-East) for 1.4 km
11:20	50.4 km	Turn RIGHT (South-East) onto Chemin Avila for 0.2 km
11:22	50.6 km	Turn RIGHT (South-West) onto Chemin de la Gare for 20 m
11:22	50.6 km	10 Arrive near Saint-Sauveur-des-Monts
11:52	50.6 km	Depart near Saint-Sauveur-des-Monts on Chemin de la Gare (East) for 10 m
11:52	50.6 km	Turn RIGHT (East) onto Chemin des Trois-Villages for 0.5 km
11:54	51.1 km	Turn LEFT (North) onto Chemin des Hirondelles, then immediately turn RIGHT (South) onto Chemin Avila for 3.2 km
12:04	54.3 km	Turn RIGHT (West) onto Chemin de Ste-Anne-des-Lacs for 30 m
12:05	54.3 km	11 At near Prévost, stay on Chemin de Ste-Anne-des-Lacs (West) for 1.7 km
12:10	56.1 km	Turn LEFT (East) onto Chemin des Colibris for 0.9 km
12:13	56.9 km	12 At near Prévost, stay on Chemin des Colibris (East) for 0.4 km
12:14	57.3 km	Turn LEFT (North-West) onto Chemin des Chênes for 0.3 km
12:16	57.6 km	Turn RIGHT (North) onto Rue du Mont-Ste-Anne for 2.0 km
12:20	59.6 km	13 At near Prévost, stay on Rue du Mont-Ste-Anne (North-East) for 0.6 km
12:21	60.3 km	Road name changes to Montée Ste-Thérèse for 0.3 km
12:22	60.6 km	14 At near Prévost, stay on Montée Ste-Thérèse (South) for 0.5 km
12:23	61.1 km	15 At near Prévost, stay on Montée Ste-Thérèse (South) for 9.2 km



12:42 70.3 km Turn LEFT (East) onto Boulevard de la Salette for 1.0 km
12:47 71.3 km **16** Arrive near Lafontaine