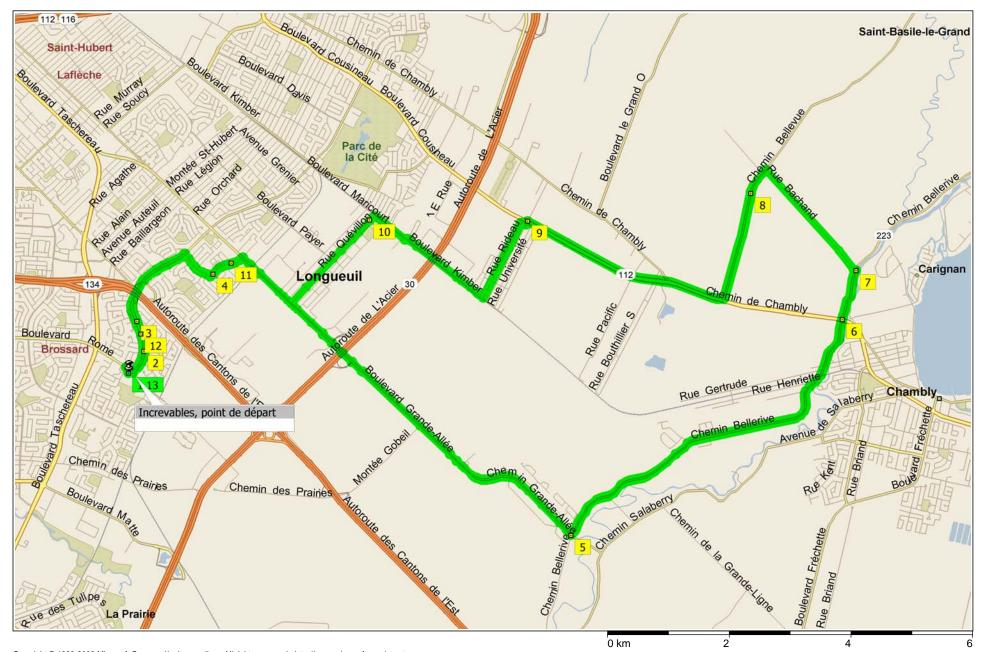
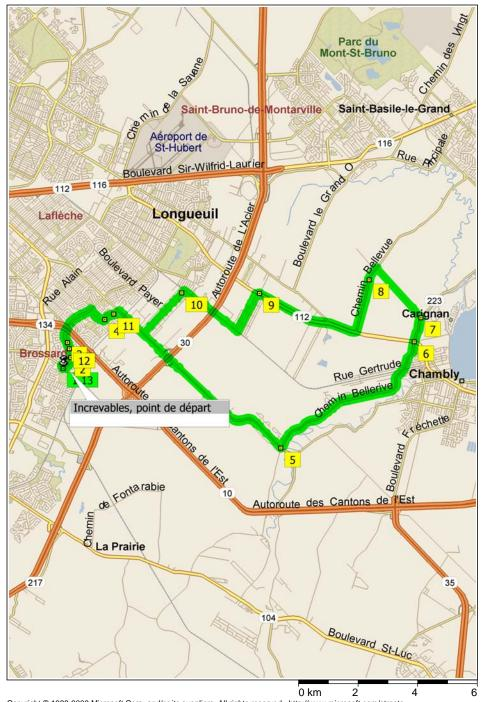
merc_Chambly_Bachand_37

37.5 kilometers; 2 hours, 25 minutes

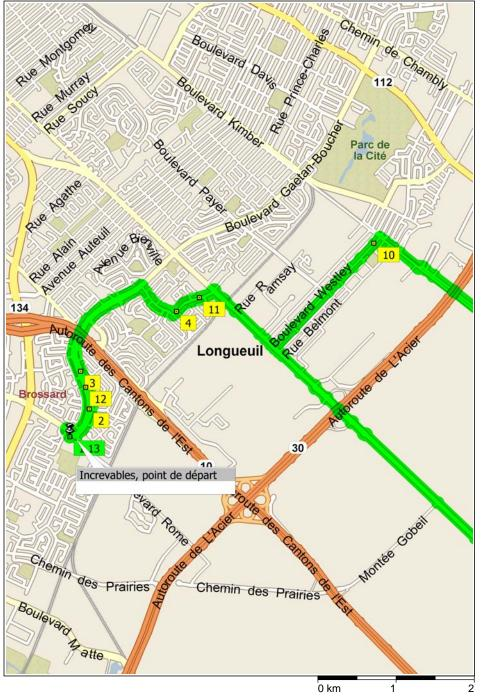


Copyright © 1988-2003 Microsoft Corp. and/or its suppliers. All rights reserved. http://www.microsoft.com/streets © Copyright 2002 by Geographic Data Technology, Inc. All rights reserved. © 2002 Navigation Technologies. All rights reserved. This data includes information taken with permission from Canadian authorities © 1991-2002 Government of Canada (Statistics Canada and/or Geomatics Canada), all rights reserved.



09:00	0.0 km	 Depart Increvables, point de départ on Local road(s) (North-East) for 50 m
09:00	0.1 km	Turn RIGHT (East) onto Boulevard Rome, then immediately turn LEFT (East) onto Boulevard Milan for 0.5 km
09:04	0.5 km	Turn LEFT (West) onto Avenue Maupassant for 20 m
09:04	0.6 km	2 At near La Prairie, return East on Avenue Maupassant for 20 m
09:04	0.6 km	Turn LEFT (North) onto Boulevard Milan for 0.5 km
09:07	1.1 km	 At near La Prairie, stay on Boulevard Milan (North) for 1.6 km
09:15	2.7 km	Turn RIGHT (South-East) onto Avenue Bienvenue for 0.6 km
09:17	3.3 km	Turn LEFT (North-East) onto Avenue Baudelaire for 70 m
09:17	3.3 km	4 At 5950 Avenue Baudelaire, Longueuil QC, stay on Avenue Baudelaire (North-East) for 0.6 km
09:20	3.9 km	Turn RIGHT (South-East) onto Boulevard Grande-Allée for 5.3 km
09:38	9.2 km	Road name changes to Chemin Grande-Allée for 2.0 km
09:45	11.2 km	5 At near Chambly, turn LEFT (North-East) onto Chemin Bellerive for 6.3 km
10:12	17.5 km	Road name changes to Local road(s) for 20 m
10:12	17.6 km	6 At Chemin Bellerive, Carignan QC, road name changes to RTE-223 [Chemin Bellerive] for 0.9 km
10:16	18.4 km	7 At 1401 Rue Bachand, Carignan QC, turn LEFT (West) onto Rue Bachand for 2.2 km
10:23	20.6 km	Turn LEFT (South-West) onto Chemin Bellevue for 0.5 km
10:24	21.2 km	8 At 1874 Chemin Bellevue, Carignan QC, stay on Chemin Bellevue (South) for 1.8 km
10:28	22.9 km	Take Local road(s) (RIGHT) onto RTE-112 [Chemin de Chambly] for 3.5 km
10:38	26.5 km	9 At 2597 Blvd Mountainview, Longueuil QC, turn LEFT (South) onto Boulevard Mountainview for 70 m
10:39	26.5 km	Turn RIGHT (West) onto Rue Rideau for 1.5 km
10:44	28.0 km	Turn RIGHT (North-West) onto Boulevard Kimber for 1.6 km

Copyright © 1988-2003 Microsoft Corp. and/or its suppliers. All rights reserved. http://www.microsoft.com/streets © Copyright 2002 by Geographic Data Technology, Inc. All rights reserved. © 2002 Navigation Technologies. All rights reserved. This data includes information taken with permission from Canadian authorities © 1991-2002 Government of Canada (Statistics Canada and/or Geomatics Canada), all rights reserved.



10:50	29.7 km	Turn RIGHT (North-West) onto Boulevard Maricourt for 0.7 km
10:53	30.3 km	Turn LEFT (South-West) onto Rue Quévillon for 0.1 km
10:53	30.4 km	10 At 4084 Rue Quévillon, Longueuil QC, stay on Rue Quévillon (South-West) for 1.9 km
10:59	32.3 km	Turn RIGHT (North-West) onto Boulevard Grande-Allée for 1.1 km
11:05	33.4 km	Turn LEFT (South-West) onto Local road(s) for 20 m
11:05	33.5 km	Road name changes to Avenue Baudelaire for 0.2 km
11:06	33.7 km	11 At 5598 Avenue Baudelaire, Longueuil QC, stay on Avenue Baudelaire (West) for 0.4 km
11:08	34.1 km	Turn RIGHT (North-West) onto Avenue Bienvenue for 0.6 km
11:10	34.7 km	Turn LEFT (South-West) onto Boulevard Milan for 1.8 km
11:19	36.5 km	 At near La Prairie, stay on Boulevard Milan (South) for 0.7 km
11:22	37.1 km	Turn RIGHT (North-West) onto Boulevard Rome, then immediately turn LEFT (South-West) onto Rue Neuville for 0.2 km
11:24	37.3 km	Turn LEFT (South-East) onto Boulevard Rome for 90 m
11:25	37.4 km	Turn RIGHT (South-West) onto Local road(s) for 50 m
11:25	37.5 km	13 Arrive Increvables, point de départ

Copyright © 1988-2003 Microsoft Corp. and/or its suppliers. All rights reserved. http://www.microsoft.com/streets © Copyright 2002 by Geographic Data Technology, Inc. All rights reserved. © 2002 Navigation Technologies. All rights reserved. This data includes information taken with permission from Canadian authorities © 1991-2002 Government of Canada (Statistics Canada and/or Geomatics Canada), all rights reserved.